
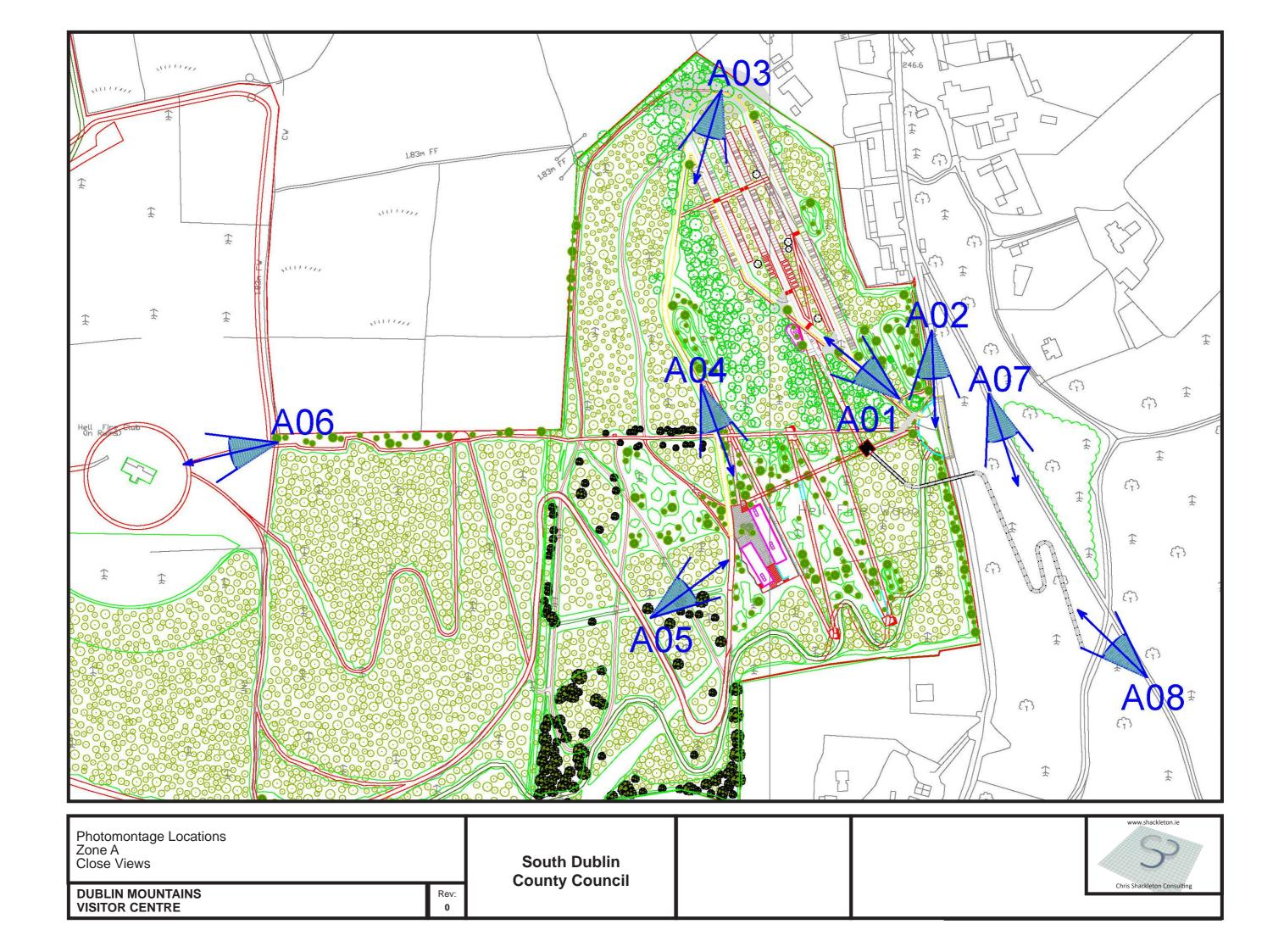
Photomontages DUBLIN MOUNTAINS VISITOR CENTRE



Entrance – approaching new car-park A01 Existing Proposed - year 5 Along R115 toward new bridge A02 Existing Proposed - year 5 Corner of road turning up towards DMVC – near adjacent property bdy A03 Existing Proposed - year 5 Approaches to new building A04 Existing Proposed - year 5 Looking down at centre from main road A05 Existing Proposed - year 5 Approaches to Hellfire Club A06 Existing Proposed - year 5 Bridge from Main Ride – Masseys North A07 Existing Proposed - year 5 Bridge from Main Ride – Masseys South A08 Existing Proposed - year 5 View from R115 Kilakee Road looking South A09 Existing Proposed - year 5





Name A01
Status Existing
Reference: Entrance – approaching new car-park

DUBLIN MOUNTAINS VISITOR CENTRE

Rev:

South Dublin County Council **Camera location** 712027, 723752, 267.0

Target Direction 711794, 723943, 288.7

Camera Canon 6D Lens Canon EF 50mm HView Angle Nominal 40 degrees

Date/Time: 12/07/2017 12:19



Status Proposed - Year 5
Reference: Entrance – approaching new car-park

DUBLIN MOUNTAINS VISITOR CENTRE


Rev:

South Dublin County Council **Camera location** 712027, 723752, 267.0

Target Direction 711794, 723943, 288.7

Camera Canon 6D Lens Canon EF 50mm HView Angle Nominal 40 degrees

Date/Time: 12/07/2017 12:19



Name A02
Status Existing
Reference: Along R115 toward new bridge

DUBLIN MOUNTAINS VISITOR CENTRE


Rev:

South Dublin County Council **Camera location** 712052, 723805, 260.4

Target Direction 712060, 723599, 281.0

Camera Canon 6D Lens Canon EF 50mm HView Angle Nominal 40 degrees

Date/Time: 12/07/2017 14:09



Name A02 Status Proposed - Year 5 Reference: Along R115 toward new bridge

DUBLIN MOUNTAINS VISITOR CENTRE

Rev:

South Dublin County Council **Camera location** 712052, 723805, 260.4

Target Direction 712060, 723599, 281.0

Camera Canon 6D Lens Canon EF 50mm HView Angle Nominal 40 degrees

Date/Time: 12/07/2017 14:09



Name A03
Status Existing
Reference: Corner of road turning up towards DMVC – near adjacent property bdy

DUBLIN MOUNTAINS VISITOR CENTRE


Rev:

South Dublin County Council Camera location 711889, 723991, 282.7

Target Direction 711796, 723668, 295.2

Camera Canon 6D Lens Canon EF 50mm HView Angle Nominal 40 degrees

Date/Time: 12/07/2017 12:43



Name A03
Status Proposed - Year 5
Reference: Corner of road turning up towards DMVC – near adjacent property bdy

DUBLIN MOUNTAINS VISITOR CENTRE

Rev:

South Dublin County Council Camera location 711889, 723991, 282.7

Target Direction 711796, 723668, 295.2

Camera Canon 6D Lens Canon EF 50mm HView Angle Nominal 40 degrees

Date/Time: 12/07/2017 12:43



Name A04
Status Existing
Reference: Approaches to new building

DUBLIN MOUNTAINS VISITOR CENTRE

Rev:

South Dublin County Council Camera location 711873, 723763, 296.1

Target Direction 711954, 723537, 331.6

Camera Canon 6D Lens Canon EF 50mm HView Angle Nominal 40 degrees

Date/Time: 12/07/2017 12:57



Name A04
Status Proposed - Year 5
Reference: Approaches to new building

DUBLIN MOUNTAINS VISITOR CENTRE

Rev:

South Dublin County Council Camera location 711873, 723763, 296.1

Target Direction 711954, 723537, 331.6

Camera Canon 6D Lens Canon EF 50mm HView Angle Nominal 40 degrees

Date/Time: 12/07/2017 12:57





Name A05
Status Existing
Reference: Looking down at centre from main road

DUBLIN MOUNTAINS VISITOR CENTRE

Rev:

South Dublin County Council **Camera location** 711834, 723582, 324.9

Target Direction 711888, 723622, 312.9

Camera Canon 6D Lens Canon EF 50mm HView Angle Nominal 40 degrees

Date/Time: 12/07/2017 13:12





Name A05
Status Proposed - Year 5
Reference: Looking down at centre from main road

DUBLIN MOUNTAINS VISITOR CENTRE

Rev:

South Dublin County Council **Camera location** 711834, 723582, 324.9

Target Direction 711888, 723622, 312.9

Camera Canon 6D Lens Canon EF 50mm HView Angle Nominal 40 degrees

Date/Time: 12/07/2017 13:12



Name A06
Status Existing
Reference: Approaches to Hellfire Club

DUBLIN MOUNTAINS VISITOR CENTRE

South Dublin County Council

Rev:

Camera location 711545, 723718, 374.2

Target Direction 711437, 723693, 391.5

Camera Canon 6D Lens Canon EF 50mm HView Angle Nominal 40 degrees

Date/Time: 12/07/2017 13:28



Name A06
Status Proposed - Year 5
Reference: Approaches to Hellfire Club

DUBLIN MOUNTAINS VISITOR CENTRE


Rev:

South Dublin County Council **Camera location** 711545, 723718, 374.2

Target Direction 711437, 723693, 391.5

Camera Canon 6D Lens Canon EF 50mm HView Angle Nominal 40 degrees

Date/Time: 12/07/2017 13:28



Name A07
Status Existing
Reference: Bridge from Main Ride – Masseys North

DUBLIN MOUNTAINS VISITOR CENTRE

South Dublin County Council

Rev:


Camera location 712096, 723756, 257.0

Target Direction 712123, 723672, 270.4

Camera Canon 6D Lens Canon EF 50mm HView Angle Nominal 40 degrees

Date/Time: 12/07/2017 14:46





Name A07
Status Proposed - Year 5
Reference: Bridge from Main Ride – Masseys North

DUBLIN MOUNTAINS VISITOR CENTRE

Rev:

South Dublin County Council **Camera location** 712096, 723756, 257.0

Target Direction 712123, 723672, 270.4

Camera Canon 6D Lens Canon EF 50mm HView Angle Nominal 40 degrees

Date/Time: 12/07/2017 14:46



Name A08
Status Existing
Reference: Bridge from Main Ride – Masseys South

DUBLIN MOUNTAINS VISITOR CENTRE

South Dublin County Council

Rev:

Camera location 712219, 723536, 253.6

Target Direction 712019, 723730, 300.1

Camera Canon 6D Lens Canon EF 50mm HView Angle Nominal 40 degrees

Date/Time: 12/07/2017 14:35





Name A08
Status Proposed - Year 5
Reference: Bridge from Main Ride – Masseys South

DUBLIN MOUNTAINS VISITOR CENTRE

Rev:

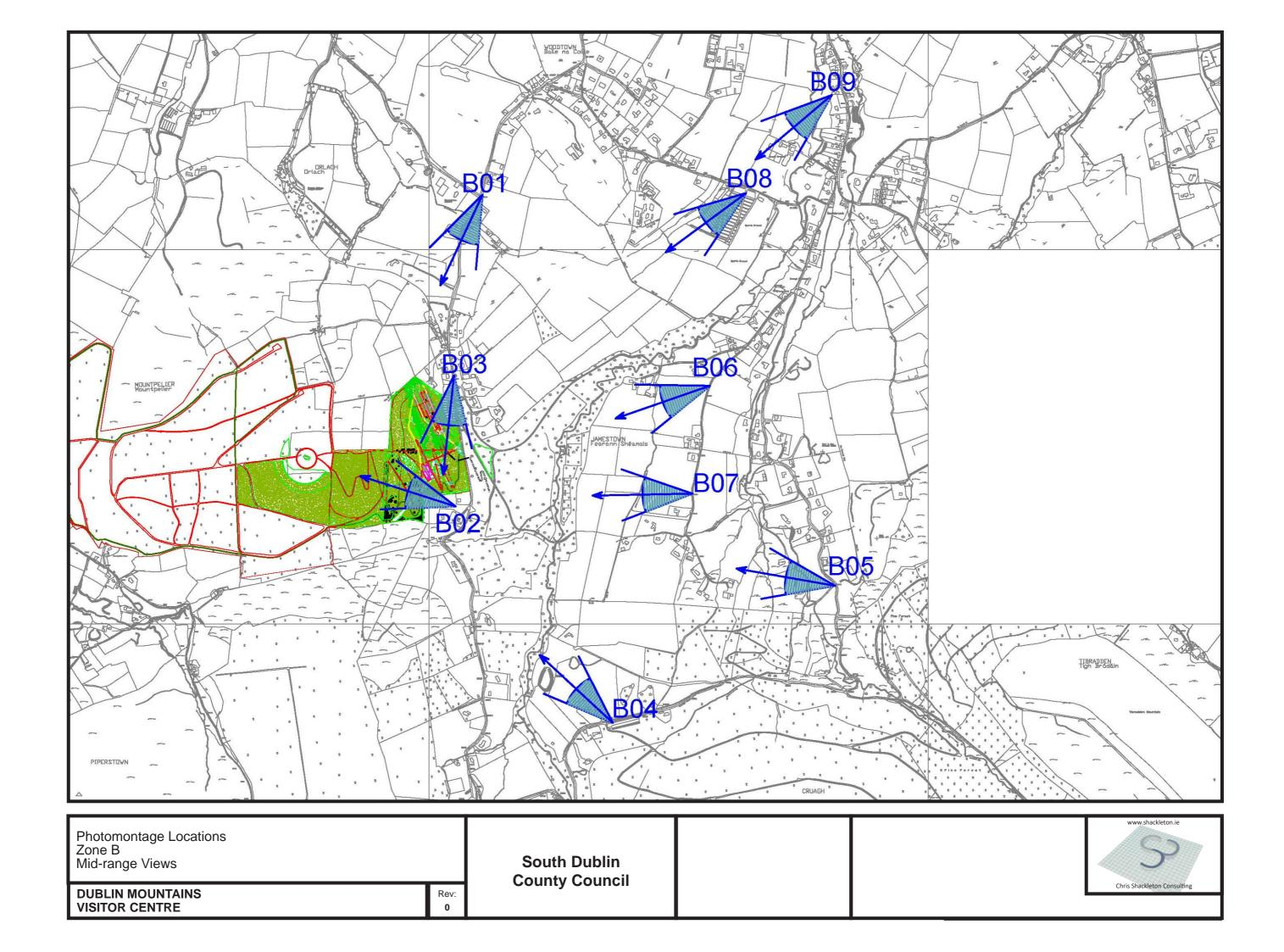
South Dublin County Council **Camera location** 712219, 723536, 253.6


Target Direction 712019, 723730, 300.1

Camera Canon 6D Lens Canon EF 50mm HView Angle Nominal 40 degrees

Date/Time: 12/07/2017 14:35

R115 near Woodtown, looking South towards site B01 **Existing** Proposed - years 5, 15 & 1 View from neighbouring property South B02 Existing Proposed - year 5 Timbertrove entrance on R115, looking South towards site entrance B03 Existing Proposed - year 5 Cruagh Wood car park looking Northwest towards site B04 Existing Proposed - years 5, 15 & 1 R116 looking Northwest towards site on Montpelier Hill. B05 Existing Proposed - years 5, 15 & 1 Third-class road (cul de sac) at Jamestown, looking West towards site. B06 Existing Proposed - years 5, 15 & 1 Third-class road (cul de sac) at Jamestown, looking Northwest towards site. B07 Existing Proposed - year 5 B08 Mount Venus Cemetery, looking Southwest towards site on Montpelier Hill **Existing** Proposed - years 5, 15 & 1 Embankment by car park for Merry Ploughboy pub on R116. B09 Existing Proposed - years 5, 15 & 1





B01 Existing R115 near Woodtown, looking South towards site Status Reference:

DUBLIN MOUNTAINS VISITOR CENTRE

South Dublin County Council

Rev:


Camera location 712141, 724748, 195.9

Target Direction 711565, 723512, 348.0

Camera Canon 6D Lens Canon EF 50mm HView Angle Nominal 40 degrees

Date/Time: 17/06/2017 17:39





B01 Proposed - Year 5 R115 near Woodtown, looking South towards site Status Reference:

DUBLIN MOUNTAINS VISITOR CENTRE

South Dublin County Council

Rev:


Camera location 712141, 724748, 195.9

Target Direction 711565, 723512, 348.0

Camera Canon 6D Lens Canon EF 50mm HView Angle Nominal 40 degrees

Date/Time: 17/06/2017 17:39





Proposed - Year 15 R115 near Woodtown, looking South towards site Status Reference:

DUBLIN MOUNTAINS VISITOR CENTRE

South Dublin County Council

Rev:


Camera location 712141, 724748, 195.9

Target Direction 711565, 723512, 348.0

Camera Canon 6D Lens Canon EF 50mm HView Angle Nominal 40 degrees

Date/Time: 17/06/2017 17:39





B01 Proposed - Year 1 R115 near Woodtown, looking South towards site Status Reference:

DUBLIN MOUNTAINS VISITOR CENTRE

Rev:

South Dublin County Council **Camera location** 712141, 724748, 195.9

Target Direction 711565, 723512, 348.0

Camera Canon 6D Lens Canon EF 50mm HView Angle Nominal 40 degrees

Date/Time: 17/06/2017 17:39





Name B02
Status Existing
Reference: View from neighbouring property South

DUBLIN MOUNTAINS VISITOR CENTRE

Rev:

South Dublin County Council Camera location 712033, 723500, 287.6

Target Direction 711565, 723649, 389.1

Camera Canon 6D Lens Canon EF 50mm HView Angle Nominal 40 degrees

Date/Time: 12/07/2017 15:23



Name B02
Status Proposed - Year 5
Reference: View from neighbouring property South

DUBLIN MOUNTAINS VISITOR CENTRE

Rev:

South Dublin County Council Camera location 712033, 723500, 287.6

Target Direction 711565, 723649, 389.1

Camera Canon 6D Lens Canon EF 50mm HView Angle Nominal 40 degrees

Date/Time: 12/07/2017 15:23



B03
Existing
Timbertrove entrance on R115,
looking South towards site entrance Status Reference:

DUBLIN MOUNTAINS VISITOR CENTRE

Rev:

South Dublin County Council **Camera location** 712027, 724024, 247.6

Target Direction 711788, 721863, 428.5

Camera Canon 6D
Lens Canon EF 50mm
HView Angle Nominal 40 degrees

Date/Time: 17/06/2017 17:29



B03
Proposed - Year 5
Timbertrove entrance on R115,
looking South towards site entrance Status Reference:

DUBLIN MOUNTAINS VISITOR CENTRE

Rev:

South Dublin County Council **Camera location** 712027, 724024, 247.6

Target Direction 711788, 721863, 428.5

Camera Canon 6D Lens Canon EF 50mm HView Angle Nominal 40 degrees

Date/Time: 17/06/2017 17:29



Name Status Reference:

B04
Existing
Cruagh Wood car park
looking Northwest towards site

DUBLIN MOUNTAINS VISITOR CENTRE

South Dublin County Council

Rev:

Camera location 712663, 722633, 349.4

Target Direction 711720, 723507, 377.5

Camera Canon 6D Lens Canon EF 50mm HView Angle Nominal 40 degrees

Date/Time: 17/06/2017 17:01



Proposed - Year 5 Cruagh Wood car park looking Northwest towards site Status Reference:

DUBLIN MOUNTAINS VISITOR CENTRE

South Dublin County Council

Rev:

Camera location 712663, 722633, 349.4

Target Direction 711720, 723507, 377.5

Camera Canon 6D Lens Canon EF 50mm HView Angle Nominal 40 degrees

Date/Time: 17/06/2017 17:01





Proposed - Year 15 Cruagh Wood car park looking Northwest towards site Status Reference:

DUBLIN MOUNTAINS VISITOR CENTRE

South Dublin County Council

Rev:

Camera location 712663, 722633, 349.4

Target Direction 711720, 723507, 377.5

Camera Canon 6D Lens Canon EF 50mm HView Angle Nominal 40 degrees

Date/Time: 17/06/2017 17:01



Proposed - Year 1
Cruagh Wood car park
looking Northwest towards site Status Reference:

DUBLIN MOUNTAINS VISITOR CENTRE

Rev:

South Dublin County Council **Camera location** 712663, 722633, 349.4

Target Direction 711720, 723507, 377.5

Camera Canon 6D Lens Canon EF 50mm HView Angle Nominal 40 degrees

Date/Time: 17/06/2017 17:01



Name Status Reference:

B05 Existing R116 looking Northwest towards site on Montpelier Hill.

DUBLIN MOUNTAINS VISITOR CENTRE

South Dublin County Council

Rev:

Camera location 713553, 723182, 246.5

Target Direction 711665, 723512, 291.2

Camera Canon 6D Lens Canon EF 50mm HView Angle Nominal 40 degrees

Date/Time: 17/06/2017 16:43





Status Reference:

Proposed - Year 5
R116 looking Northwest towards site on Montpelier Hill.

DUBLIN MOUNTAINS VISITOR CENTRE

Rev:


South Dublin County Council **Camera location** 713553, 723182, 246.5

Target Direction 711665, 723512, 291.2

Camera Canon 6D Lens Canon EF 50mm HView Angle Nominal 40 degrees

Date/Time: 17/06/2017 16:43





Status Reference:

Proposed - Year 15 R116 looking Northwest towards site on Montpelier Hill.

DUBLIN MOUNTAINS VISITOR CENTRE

Rev:

South Dublin County Council **Camera location** 713553, 723182, 246.5

Target Direction 711665, 723512, 291.2

Camera Canon 6D Lens Canon EF 50mm HView Angle Nominal 40 degrees

Date/Time: 17/06/2017 16:43





Status Reference:

Proposed - Year 1 R116 looking Northwest towards site on Montpelier Hill.

DUBLIN MOUNTAINS VISITOR CENTRE

South Dublin County Council

Rev:


Camera location 713553, 723182, 246.5

Target Direction 711665, 723512, 291.2

Camera Canon 6D Lens Canon EF 50mm HView Angle Nominal 40 degrees

Date/Time: 17/06/2017 16:43





B06
Existing
Third-class road (cul de sac) at Jamestown, looking West towards site.

DUBLIN MOUNTAINS VISITOR CENTRE

South Dublin County Council


Rev:

Camera location 713052, 723983, 194.6

Target Direction 712216, 723693, 261.3

Camera Canon 6D Lens Canon EF 50mm HView Angle Nominal 40 degrees

Date/Time: 17/06/2017 16:08



Status Reference:

B06
Proposed - Year 5
Third-class road (cul de sac) at Jamestown, looking West towards site.

DUBLIN MOUNTAINS VISITOR CENTRE

Rev:


South Dublin County Council **Camera location** 713052, 723983, 194.6

Target Direction 712216, 723693, 261.3

Camera Canon 6D Lens Canon EF 50mm HView Angle Nominal 40 degrees

Date/Time: 17/06/2017 16:08





B06
Proposed - Year 15
Third-class road (cul de sac) at Jamestown, looking West towards site. Status Reference:

DUBLIN MOUNTAINS VISITOR CENTRE


Rev:

South Dublin County Council **Camera location** 713052, 723983, 194.6

Target Direction 712216, 723693, 261.3

Camera Canon 6D Lens Canon EF 50mm HView Angle Nominal 40 degrees

Date/Time: 17/06/2017 16:08



Status Reference:

B06
Proposed - Year 1
Third-class road (cul de sac) at Jamestown, looking West towards site.

DUBLIN MOUNTAINS VISITOR CENTRE

Rev:

South Dublin County Council **Camera location** 713052, 723983, 194.6

Target Direction 712216, 723693, 261.3

Camera Canon 6D Lens Canon EF 50mm HView Angle Nominal 40 degrees

Date/Time: 17/06/2017 16:08



B07
Existing
Third-class road (cul de sac) at Jamestown, looking Northwest towards site.

DUBLIN MOUNTAINS VISITOR CENTRE

Rev:

South Dublin County Council **Camera location** 712982, 723551, 218.5

Target Direction 712216, 723536, 295.7

Camera Canon 6D Lens Canon EF 50mm HView Angle Nominal 40 degrees

Date/Time: 17/06/2017 15:50





Status Reference:

Proposed - Year 5
Third-class road (cul de sac) at Jamestown, looking Northwest towards site.

DUBLIN MOUNTAINS VISITOR CENTRE

Rev:

South Dublin County Council **Camera location** 712982, 723551, 218.5

Target Direction 712216, 723536, 295.7

Camera Canon 6D Lens Canon EF 50mm HView Angle Nominal 40 degrees

Date/Time: 17/06/2017 15:50





B08
Existing
Mount Venus Cemetery,
looking Southwest towards site on Montpelier Hill

DUBLIN MOUNTAINS VISITOR CENTRE


Rev:

South Dublin County Council **Camera location** 713197, 724755, 161.0

Target Direction 711656, 723618, 335.2

Camera Canon 6D Lens Canon EF 50mm HView Angle Nominal 40 degrees

Date/Time: 17/06/2017 15:33



B08
Proposed - Year 5
Mount Venus Cemetery,
looking Southwest towards site on Montpelier Hill Status Reference:

DUBLIN MOUNTAINS VISITOR CENTRE

Rev:

South Dublin County Council **Camera location** 713197, 724755, 161.0

Target Direction 711656, 723618, 335.2

Camera Canon 6D Lens Canon EF 50mm HView Angle Nominal 40 degrees

Date/Time: 17/06/2017 15:33





B08
Proposed - Year 15
Mount Venus Cemetery,
looking Southwest towards site on Montpelier Hill Status Reference:

DUBLIN MOUNTAINS VISITOR CENTRE

Rev:

South Dublin County Council **Camera location** 713197, 724755, 161.0

Target Direction 711656, 723618, 335.2

Camera Canon 6D Lens Canon EF 50mm HView Angle Nominal 40 degrees

Date/Time: 17/06/2017 15:33



B08
Proposed - Year 1
Mount Venus Cemetery,
looking Southwest towards site on Montpelier Hill Status Reference:

DUBLIN MOUNTAINS VISITOR CENTRE

Rev:

South Dublin County Council **Camera location** 713197, 724755, 161.0

Target Direction 711656, 723618, 335.2

Camera Canon 6D Lens Canon EF 50mm HView Angle Nominal 40 degrees

Date/Time: 17/06/2017 15:33



B09
Existing
Embankment by car park for
Merry Ploughboy pub on R116. Status Reference:

DUBLIN MOUNTAINS VISITOR CENTRE

South Dublin County Council

Rev:

Camera location 713540, 725147, 138.1

Target Direction 711732, 723618, 243.6

Camera Canon 6D Lens Canon EF 50mm HView Angle Nominal 40 degrees

Date/Time: 17/06/2017 15:18



Status Reference:

Proposed - Year 5
Embankment by car park for
Merry Ploughboy pub on R116.

DUBLIN MOUNTAINS VISITOR CENTRE

Rev:

South Dublin County Council Camera location 713540, 725147, 138.1

Target Direction 711732, 723618, 243.6

Camera Canon 6D Lens Canon EF 50mm HView Angle Nominal 40 degrees

Date/Time: 17/06/2017 15:18





Status Reference:

Proposed - Year 15
Embankment by car park for
Merry Ploughboy pub on R116.

DUBLIN MOUNTAINS VISITOR CENTRE

Rev:

South Dublin County Council Camera location 713540, 725147, 138.1

Target Direction 711732, 723618, 243.6

Camera Canon 6D Lens Canon EF 50mm HView Angle Nominal 40 degrees

Date/Time: 17/06/2017 15:18



Status Reference:

Proposed - Year 1
Embankment by car park for
Merry Ploughboy pub on R116.

DUBLIN MOUNTAINS VISITOR CENTRE

Rev:

South Dublin County Council Camera location 713540, 725147, 138.1

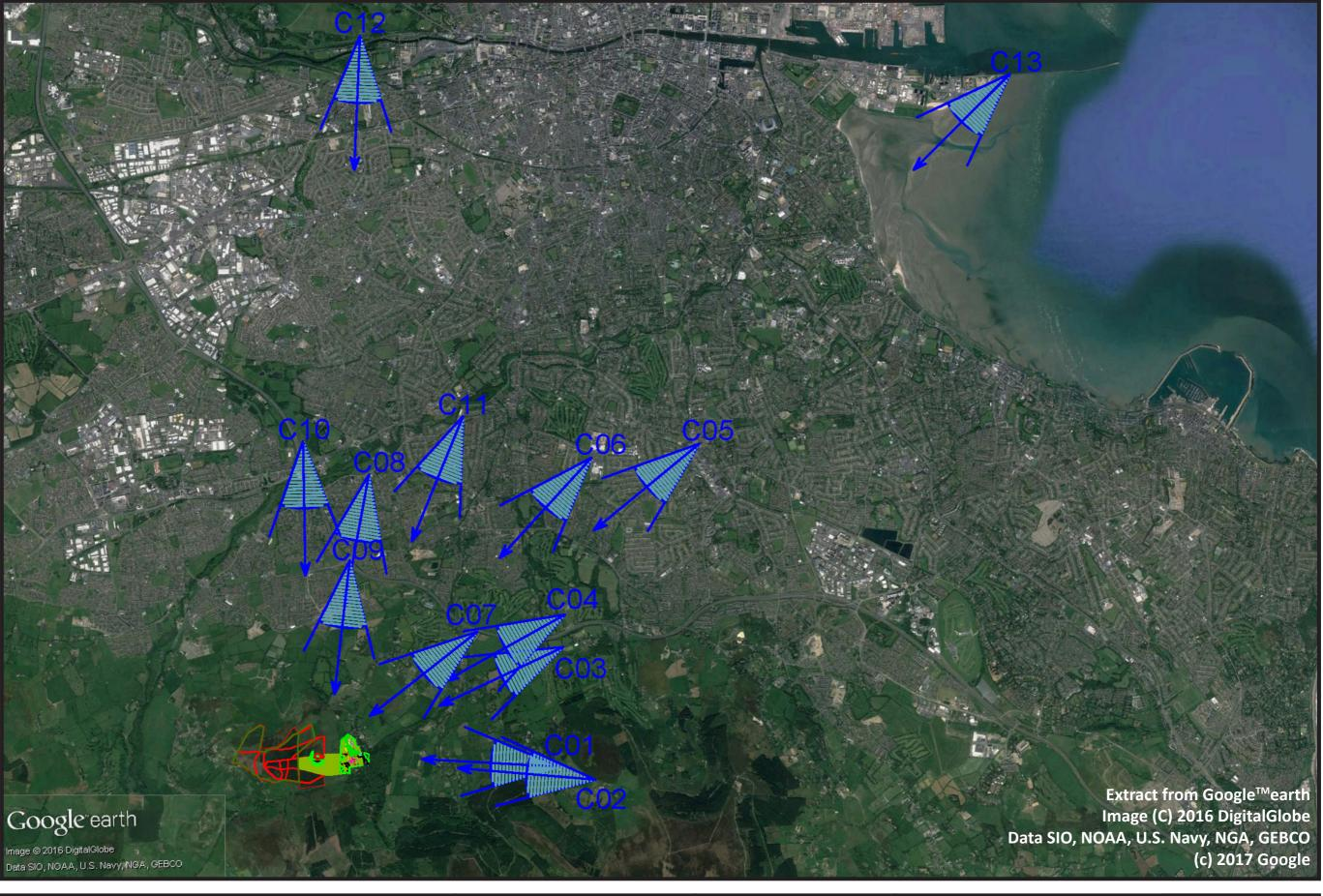
Target Direction 711732, 723618, 243.6

Camera Canon 6D Lens Canon EF 50mm HView Angle Nominal 40 degrees

Date/Time: 17/06/2017 15:18

- CO1 West towards site from halfway up Kilmashogue Lane.
 - Existing
 - Proposed years 5, 15 & 1
- CO2 Northwest towards site from end of Kilmashogue Lane (cul de sac).
 - Existing
 - Proposed years 5, 15 & 1
- CO3 Southwest towards site from entrance to Kilmashogue Golf.
 - Existing
 - Proposed years 5, 15 & 1
- CO4 Southwest towards site from Marley Park.
 - Existing
 - Proposed year 5
- CO5 Southwest towards site from Northbound platform of Dundrum Luas Stop.
 - Existing
 - Proposed year 5
- CO6 Southwest towards site from near Nutgrove Shopping.
 - Existing
 - Proposed year 5
- CO7 Southwest Kilmashogue Cemetery similar aspect to view from M50 (northwards lane).
 - Existing
 - Proposed year 5
- CO8 Southwest towards site from car park of Ballyboden St. Enda's GAA Club.
 - Existing
 - Proposed year 5
- C09 Junction 12 M50 Knocklyon
 - Existing
 - Proposed years 5, 15 & 1

- C10 Artificial Mound at Spawell end of Tymon Park
 - Existing
 - Proposed year 5
- C11 Rathfarnham Shopping Centre
 - Existing
 - Proposed year 5
- C12 Pheonix Park
 - Existing
 - Proposed year 5
- C13 Ringsend
 - Existing
 - Proposed year 5



Photomontage Locations Zone C Distant Views

DUBLIN MOUNTAINS VISITOR CENTRE Rev:

South Dublin County Council





C01 Existing West towards site from halfway up Kilmashogue Lane.

DUBLIN MOUNTAINS VISITOR CENTRE

South Dublin County Council

Rev:

Camera location 714948, 723541, 284.5

Target Direction 713573, 723618, 279.8

Camera Canon 6D Lens Canon EF 50mm HView Angle Nominal 40 degrees

Date/Time: 17/06/2017 14:50



Status Reference:

Proposed - Year 5
West towards site from halfway up
Kilmashogue Lane.

DUBLIN MOUNTAINS VISITOR CENTRE

Rev:

South Dublin County Council **Camera location** 714948, 723541, 284.5

Target Direction 713573, 723618, 279.8

Camera Canon 6D Lens Canon EF 50mm HView Angle Nominal 40 degrees

Date/Time: 17/06/2017 14:50





Status Reference:

Proposed - Year 15 West towards site from halfway up Kilmashogue Lane.

DUBLIN MOUNTAINS VISITOR CENTRE

Rev:

South Dublin County Council **Camera location** 714948, 723541, 284.5

Target Direction 713573, 723618, 279.8

Camera Canon 6D Lens Canon EF 50mm HView Angle Nominal 40 degrees

Date/Time: 17/06/2017 14:50





Status Reference:

Proposed - Year 1
West towards site from halfway up
Kilmashogue Lane.

DUBLIN MOUNTAINS VISITOR CENTRE

Rev:

South Dublin County Council **Camera location** 714948, 723541, 284.5

Target Direction 713573, 723618, 279.8

Camera Canon 6D Lens Canon EF 50mm HView Angle Nominal 40 degrees

Date/Time: 17/06/2017 14:50





C02
Existing
Northwest towards site from end of Kilmashogue Lane (cul de sac).

DUBLIN MOUNTAINS VISITOR CENTRE

Rev:

South Dublin County Council **Camera location** 715466, 723348, 359.0

Target Direction 712344, 723618, 331.0

Camera Canon 6D Lens Canon EF 50mm HView Angle Nominal 40 degrees

Date/Time: 17/06/2017 14:59



Proposed - Year 5
Northwest towards site from end of Kilmashogue Lane (cul de sac). Status Reference:

DUBLIN MOUNTAINS VISITOR CENTRE

Rev:

South Dublin County Council **Camera location** 715466, 723348, 359.0

Target Direction 712344, 723618, 331.0

Camera Canon 6D Lens Canon EF 50mm HView Angle Nominal 40 degrees

Date/Time: 17/06/2017 14:59



Proposed - Year 15
Northwest towards site from end of Kilmashogue Lane (cul de sac). Status Reference:

DUBLIN MOUNTAINS VISITOR CENTRE

South Dublin County Council

Rev:

Camera location 715466, 723348, 359.0

Target Direction 712344, 723618, 331.0

Camera Canon 6D Lens Canon EF 50mm HView Angle Nominal 40 degrees

Date/Time: 17/06/2017 14:59



Proposed - Year 1
Northwest towards site from end of Kilmashogue Lane (cul de sac). Status Reference:

DUBLIN MOUNTAINS VISITOR CENTRE

South Dublin County Council

Rev:

Camera location 715466, 723348, 359.0

Target Direction 712344, 723618, 331.0

Camera Canon 6D Lens Canon EF 50mm HView Angle Nominal 40 degrees

Date/Time: 17/06/2017 14:59





C03
Existing
Southwest towards site from entrance to Kilmashogue Golf.

DUBLIN MOUNTAINS VISITOR CENTRE

South Dublin County Council

Rev:

Camera location 715003, 725323, 130.9

Target Direction 711500, 723618, 354.2

Camera Canon 6D Lens Canon EF 50mm HView Angle Nominal 40 degrees

Date/Time: 17/06/2017 14:29



Status Reference:

Proposed - Year 5
Southwest towards site from entrance to Kilmashogue Golf.

DUBLIN MOUNTAINS VISITOR CENTRE

South Dublin County Council

Rev:

Camera location 715003, 725323, 130.9

Target Direction 711500, 723618, 354.2

Camera Canon 6D Lens Canon EF 50mm HView Angle Nominal 40 degrees

Date/Time: 17/06/2017 14:29



Status Reference:

Proposed - Year 15
Southwest towards site from entrance to Kilmashogue Golf.

DUBLIN MOUNTAINS VISITOR CENTRE

Rev:

South Dublin County Council **Camera location** 715003, 725323, 130.9

Target Direction 711500, 723618, 354.2

Camera Canon 6D Lens Canon EF 50mm HView Angle Nominal 40 degrees

Date/Time: 17/06/2017 14:29



Status Reference:

Proposed - Year 1
Southwest towards site from entrance to Kilmashogue Golf.

DUBLIN MOUNTAINS VISITOR CENTRE

South Dublin County Council

Rev:

Camera location 715003, 725323, 130.9

Target Direction 711500, 723618, 354.2

Camera Canon 6D Lens Canon EF 50mm HView Angle Nominal 40 degrees

Date/Time: 17/06/2017 14:29





Name C04
Status Existing
Reference: Southwest towards site from Marley Park.

DUBLIN MOUNTAINS VISITOR CENTRE

Rev:

South Dublin County Council **Camera location** 715028, 725805, 115.8

Target Direction 711181, 723618, 542.2

Camera Canon 6D Lens Canon EF 50mm HView Angle Nominal 40 degrees

Date/Time: 17/06/2017 14:17



Name C04
Status Proposed - Year 5
Reference: Southwest towards site from Marley Park.

DUBLIN MOUNTAINS VISITOR CENTRE

Rev:

South Dublin County Council **Camera location** 715028, 725805, 115.8

Target Direction 711181, 723618, 542.2

Camera Canon 6D Lens Canon EF 50mm HView Angle Nominal 40 degrees

Date/Time: 17/06/2017 14:17



C05
Existing
Southwest towards site from
Northbound platform of Dundrum Luas Stop.

DUBLIN MOUNTAINS VISITOR CENTRE

Rev:

South Dublin County Council **Camera location** 716975, 728348, 55.6

Target Direction 711362, 723618, 203.0

Camera Canon 6D Lens Canon EF 50mm HView Angle Nominal 40 degrees

Date/Time: 17/06/2017 12:02





Status Reference:

Proposed - Year 5
Southwest towards site from
Northbound platform of Dundrum Luas Stop.

DUBLIN MOUNTAINS VISITOR CENTRE

Rev:


South Dublin County Council **Camera location** 716975, 728348, 55.6

Target Direction 711362, 723618, 203.0

Camera Canon 6D Lens Canon EF 50mm HView Angle Nominal 40 degrees

Date/Time: 17/06/2017 12:02





C06
Existing
Southwest towards site from near
Nutgrove Shopping. Status Reference:

DUBLIN MOUNTAINS VISITOR CENTRE

South Dublin County Council

Rev:

Camera location 715409, 728139, 56.9

Target Direction 711376, 723618, 199.6

Camera Canon 6D Lens Canon EF 50mm HView Angle Nominal 40 degrees

Date/Time: 17/06/2017 12:44





Status Reference:

C06
Proposed - Year 5
Southwest towards site from near
Nutgrove Shopping.

DUBLIN MOUNTAINS VISITOR CENTRE


Rev:

South Dublin County Council **Camera location** 715409, 728139, 56.9

Target Direction 711376, 723618, 199.6

Camera Canon 6D Lens Canon EF 50mm HView Angle Nominal 40 degrees

Date/Time: 17/06/2017 12:44



Name Status Reference:

C07
Existing
Southwest Kilmashogue Cemetery similar aspect to view from M50 (northwards lane).

DUBLIN MOUNTAINS VISITOR CENTRE

Rev:


South Dublin County Council Camera location 713751, 725550, 129.7

Target Direction 711352, 723618, 296.1

Camera Canon 6D Lens Canon EF 50mm HView Angle Nominal 40 degrees

Date/Time: 18/06/2017 15:53





Status Reference:

Proposed - Year 5
Southwest Kilmashogue Cemetery similar aspect to view from M50 (northwards lane).

DUBLIN MOUNTAINS VISITOR CENTRE

Rev:

South Dublin County Council Camera location 713751, 725550, 129.7

Target Direction 711352, 723618, 296.1

Camera Canon 6D Lens Canon EF 50mm HView Angle Nominal 40 degrees

Date/Time: 18/06/2017 15:53



Name Status Reference:

C08
Existing
Southwest towards site from car park of Ballyboden St. Enda's GAA Club.

DUBLIN MOUNTAINS VISITOR CENTRE

South Dublin County Council

Rev:

Camera location 712179, 727889, 66.1

Target Direction 711408, 723611, 147.9

Camera Canon 6D Lens Canon EF 50mm HView Angle Nominal 40 degrees

Date/Time: 17/06/2017 11:31



Name

C08
Proposed - Year 5
Southwest towards site from car park of Ballyboden St. Enda's GAA Club. Status Reference:

DUBLIN MOUNTAINS VISITOR CENTRE

Rev:

South Dublin County Council **Camera location** 712179, 727889, 66.1

Target Direction 711408, 723611, 147.9

Camera Canon 6D Lens Canon EF 50mm HView Angle Nominal 40 degrees

Date/Time: 17/06/2017 11:31





Name C09
Status Existing
Reference: Junction 12 M50 Knocklyon

DUBLIN MOUNTAINS VISITOR CENTRE

South Dublin County Council

Rev:

Camera location 711901, 726608, 92.5

Target Direction 711566, 723611, 374.2

Camera Canon 6D Lens Canon EF 50mm HView Angle Nominal 40 degrees

Date/Time: 12/07/2017 16:20



Status Proposed - Year 5
Reference: Junction 12 M50 Knocklyon

DUBLIN MOUNTAINS VISITOR CENTRE

Rev:

South Dublin County Council

Camera location 711901, 726608, 92.5

Target Direction 711566, 723611, 374.2

Camera Canon 6D Lens Canon EF 50mm HView Angle Nominal 40 degrees

Date/Time: 12/07/2017 16:20

www.shackleton.ie

Chris Shackleton Consulting



Status Proposed - Year 15
Reference: Junction 12 M50 Knocklyon

DUBLIN MOUNTAINS VISITOR CENTRE South Dublin County Council

Rev:

Camera location 711901, 726608, 92.5

Target Direction 711566, 723611, 374.2

Camera Canon 6D Lens Canon EF 50mm HView Angle Nominal 40 degrees

Date/Time: 12/07/2017 16:20





Status Proposed - Year 1
Reference: Junction 12 M50 Knocklyon

DUBLIN MOUNTAINS VISITOR CENTRE

Rev:

South Dublin County Council **Camera location** 711901, 726608, 92.5

Target Direction 711566, 723611, 374.2

Camera Canon 6D Lens Canon EF 50mm HView Angle Nominal 40 degrees

Date/Time: 12/07/2017 16:20



Name Status Reference:

C10 Existing Artificial Mound at Spawell end of Tymon Park

DUBLIN MOUNTAINS VISITOR CENTRE

South Dublin County Council

Rev:

Camera location 711222, 728384, 84.8

Target Direction 711309, 723618, 54.4

Camera Canon 6D Lens Canon EF 50mm HView Angle Nominal 40 degrees

Date/Time: 17/06/2017 11:05





Status Reference:

Proposed - Year 5 Artificial Mound at Spawell end of Tymon Park

DUBLIN MOUNTAINS VISITOR CENTRE

South Dublin County Council

Rev:

Camera location 711222, 728384, 84.8

Target Direction 711309, 723618, 54.4

Camera Canon 6D Lens Canon EF 50mm HView Angle Nominal 40 degrees

Date/Time: 17/06/2017 11:05



Name C11
Status Existing
Reference: Rathfarnham Shopping Centre

DUBLIN MOUNTAINS VISITOR CENTRE

South Dublin County Council

Rev:

Camera location 713545, 728755, 51.4

Target Direction 711496, 723618, 396.6

Camera Canon 6D
Lens Canon EF 50mm
HView Angle Nominal 40 degrees

Date/Time: 12/07/2017 15:53



Status Proposed - Year 5
Reference: Rathfarnham Shopping Centre

DUBLIN MOUNTAINS VISITOR CENTRE

Rev:

South Dublin County Council **Camera location** 713545, 728755, 51.4

Target Direction 711496, 723618, 396.6

Camera Canon 6D
Lens Canon EF 50mm
HView Angle Nominal 40 degrees

Date/Time: 12/07/2017 15:53



Name C12 Status Existing Reference: Pheonix Park

DUBLIN MOUNTAINS VISITOR CENTRE South Dublin County Council

Rev:

Camera location 712050, 734417, 31.7

Target Direction 711596, 723618, 270.1

Camera Canon 6D Lens Canon EF 50mm HView Angle Nominal 40 degrees

Date/Time: 17/06/2017 18:32





Name C12 Status Proposed - Year 5 Reference: Pheonix Park

DUBLIN MOUNTAINS VISITOR CENTRE

Rev:

South Dublin County Council **Camera location** 712050, 734417, 31.7

Target Direction 711596, 723618, 270.1

Camera Canon 6D Lens Canon EF 50mm HView Angle Nominal 40 degrees

Date/Time: 17/06/2017 18:32





Name C13 Status Existing Reference: Ringsend

DUBLIN MOUNTAINS VISITOR CENTRE South Dublin County Council

Rev:


Camera location 721483, 733850, 3.9

Target Direction 711435, 723594, 485.9

Camera Canon 6D Lens Canon EF 50mm HView Angle Nominal 40 degrees

Date/Time: 17/06/2017 19:23





Name C13 Status Proposed - Year 5 Reference: Ringsend

DUBLIN MOUNTAINS VISITOR CENTRE

Rev:

South Dublin County Council **Camera location** 721483, 733850, 3.9

Target Direction 711435, 723594, 485.9

Camera Canon 6D Lens Canon EF 50mm HView Angle Nominal 40 degrees

Date/Time: 17/06/2017 19:23



